

# BULLETIN

Volume 87 Number 3

May-June 2012

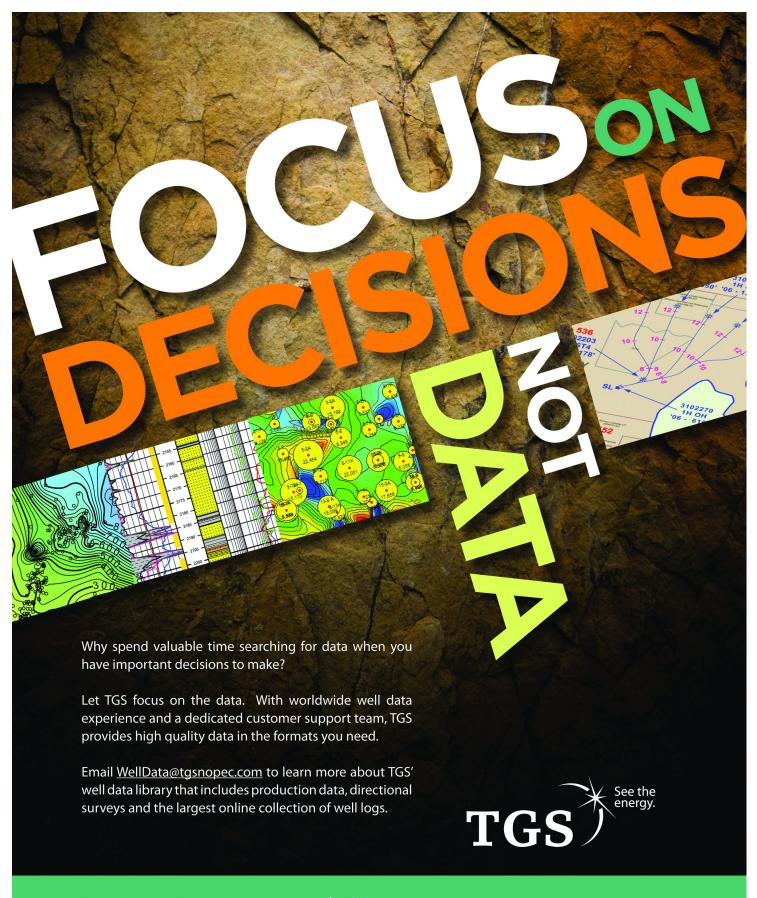
### **IN THIS ISSUE**

Memorial:
Graham Curtis

Field Conference:
Palo Duro Canyon

**KGS Golf Tournament Registration** 





Learn more at www.tgsnopec.com/welldata

### **Table of Contents**

### **Features**

Memorial	•••••	• • • • •	• • • • •	• • • • •	• • • • •	• • • • •	• • • • •	• • • • •	16
Earth Day	Activi	ities	••••	• • • • •	• • • • •	• • • • •	• • • • • •		17

### **Departments & Columns:**

KGS Tech Talks	4
President's Letter	7
Advertiser's Directory	8
From the Manager	9
KGS Board Minutes	14
Professional Directory	19 & 20
Exploration Highlights	22
Kansas Geological Foundation	24
KGF Memorials	26

### ON THE COVER:

View of Palo Duro Canyon, southeast of Amarillo in the Texas panhandle.

AAPG Mid-Continent Section Field Conference is planned for October. See details on pages 10—12

### **CALL FOR PAPERS**

The Kansas Geological Society Bulletin, which is published bimonthly both in hard-copy and electronic format, seeks short papers dealing with any aspect of Kansas geology, including petroleum geology, studies of producing oil or gas fields, and outcrop or conceptual studies. Maximum printed length of papers is 5 pages as they appear in the Bulletin, including text, references, figures and/or tables, and figure/table captions. Inquiries regarding manuscripts should be sent to Rebecca Radford, <a href="manager@kgslibrary.com">manager@kgslibrary.com</a> or mailed to 212 N. Market, Ste. 100, Wichita, KS 67202. Specific guidelines for manuscript submission appear in each issue of the Bulletin, which can also be accessed on-line at the Kansas Geological Society web site at <a href="http://www.kgslibrary.com">http://www.kgslibrary.com</a>

### **SOCIETY Technical Meetings**

### **Spring 2012 Schedule**

May 1—Dr. Jim Puckette's OSU class

May 15—WSU Students—Larry Richardson's class

May 22—Bob Workman, "Flint Hills Story (with emphasis on geology)"

May 29—Paul Ramondetta— "Effects of Karstification on Arbuckle Oil Production"

There will be no Technical Meetings in June, July, or August Talks will resume in September

### **Location for Technical Meetings**

All KGS technical presentations are held at 12:30 p.m. at the Wichita Bar Association, located at 225 N. Market, ground floor conference room, unless otherwise noted.

Note: For those geologists who need 30 points to renew their licenses, there will be a sign-in sheet at each presentation and also a certificate of attendance.

### KANSAS GEOLOGICAL SOCIETY



### **BOARD OF DIRECTORS**

PRESIDENT PRESIDENT-ELECT

Kent Scribner Dave Clothier

SECRETARY TREASURER
Robert Bayer Rocky Milford

DIRECTORS
Douglas V. Davis
Ryan Dixon

ADVISORS
Kent Crisler
Dave Goldak

Tim Hellman

### **COMMITTEE CHAIRMEN**

Advertising Kent Scribner
Advisory Kent Crisler
Dave Goldak

Annual BanquetBob BayerBudget CommitteeRocky MilfordBulletinRebecca RadfordContinuing EducationRobert CowderyDistinguished AwardsDouglas V. DavisDirectoryLarry Richardson

**Directory Environmental** Kent Matson Larry Skelton Field Trip Randy Teter Fishing Tournament **Future Plans** Ernie Morrison Golf David Barker Historian Larry Skelton Rocky Milford Investment Roger Martin Library

Ted Jochems

Membership

Nomenclature

Membership

Larry Friend

John H. Morrison, III

PicnicMarjorie NoelPublic RelationsRobert CowderyShooting TournamentLarry RichardsonTechnical ProgramRobert CowderyTicket SalesBill ShepherdWalters DigitalMarjorie Noel

### A.A.P.G. DELEGATES

Robert Cowdery Douglas Davis 2012 2012

### **BULLETIN STAFF**

**EDITOR** 

Rebecca Radford—Interim (316) 264-2985

**ADVERTISING** 

Kent Scribner

Stelbar Oil Corp. (316) 264-8378

PROFILES/MEMORIALS

Robert D. Cowdery

Consultant (316) 267-9030

**EXPLORATION HIGHLIGHTS** 

John H. Morrison, III

Independent O&G (316) 263-8281

STATE SURVEY

Rex Buchanan

KS Geological Survey (785) 864-3965

**SOCIETY NEWS** 

KGS Library (316) 265-8676

**EDITOR EMERITUS** 

Wes Hansen (316) 863-7313

### **K.G.S. LIBRARY**

PHONE 316-265-8676 FAX 316-265-1013

email: frontdesk@kgslibrary.com or

Web: www.kgslibrary.com

LIBRARY MANAGER

Rebecca Radford 265-8676 manager@kgslibrary.com

The KGS *Bulletin* is published bi-monthly by the Kansas Geological Society, with offices at 212 North Market, Wichita, Kansas 67202 Copyright 2010, The Kansas Geological Society. The purpose of the *Bulletin* is to keep members informed of the activities of the Society and to encourage the exchange and dissemination of technical information related to the Geological profession. Subscription to the *Bulletin* is by membership in the Kansas Geological Society. Limited permission is hereby given by the KGS to photocopy any material appearing in the *KGS BULLETIN* for the non-commercial purpose of scientific or educational advancement. The KGS, a scientific society, neither adopts nor supports positions of advocacy, we provide this and other forums for the presentation of diverse opinions and positions. Opinions presented in these publications do not reflect official



Eleven Trucks Serving Kansas - Colorado - Texas Nebraska - Illinois

Slickline services using the same Alpine Electronic Pressure Guages as used on DST's

Back pressure testing (G1 & G2)

DST's

### 1-800-728-5369

FAX: 1-785-625-5620 trilobite @eaglecom.net

### SHOPS LOCATED IN:

Hays, KS

Scott City, KS

Pratt, KS

Hugoton, KS

Clay City, IL

### CAN YOU NAME THE CRITTER?

Sponsored by Trilobite Testing, Inc.

Is your paleo up to date?

If you know the name of the trilobite, submit your guess via e-mail to manager@kgslibrary.com

Remember that *Trilobite Testing* is sponsoring your efforts, so be sure to thank Paul Simpson the next time you see him.

Come On People....Someone must know this critter!

Bulletin committee members and PhD's in Paleontology are prohibited from entering.



We've upgraded!!!

We now have a 44" Context Scanner


**AND** 

A 44" Cannon Plotter

Bring in your old maps, we have scanned several and they look great!

**Our pricing Special:** 

Solid color @ \$4.00/sq. ft. Line maps w/color @ \$3.00/sq. ft.



### **President's Letter**

Dear Members,

Melissa and I have just returned from the AAPG Annual Convention in Long Beach, California. We saw several of our KGS members there along with their spouses and friends. The technical talks, poster sessions, exhibits and all the rest were top-notch. It was uplifting to see so many optimistic young professionals and students in attendance, also.



One of the most impressive displays in the Exhibition Hall was a huge high-definition screen at Statoil's booth. A volume of 3D seismic was shown and rotated after we donned 3D glasses. Very neat!

It had been over 20 years since I had attended an AAPG National Convention. I have been to many NAPE Expos in the meantime. I must say that the event in Long Beach was a welcome change of pace from NAPE. I also admit that I don't miss the traffic in either Houston or Long Beach/Los Angeles, however.

I encourage everyone to attend the Kansas Geological Foundation's Spring Mixer at the Wichita Petroleum Club on May 23 as well as the upcoming Kansas Geological Society Golf Tournament on June 22 at Hidden Lakes Golf Course in Derby, Kansas.

Respectfully,

Kent Scribner



## GRADUATE EDUCATION for active professionals

Through: Leading to:

Workshops Academic credits
Field Trips Certificates (pending)

Distance Education M.S. degree

With specializations in:
Petroleum Geology
Groundwater
Exploration Geophysics
Environmental Geochemistry

### Information:

KSU Continuing Education: www.dce.ksu.edu KSU Geology Department: www.ksu.edu/geology KSU Graduate School: www.ksu.edu/grad

or e-mail George Clark, interim dept. head: <grc@ksu.edu>



### KGS Golf Friday, June 22

**Hidden Lakes Golf Course** 

### **ADVERTISER'S DIRECTORY**

	page
Allied Cementing Company, Inc	21
American Energies Corp.	12
Applied GeoPhysics	17
Duke Drilling	21
GeoCare Services AAPG	13
Kansas Geological Foundation	24
Kansas State University	8
Lockhart Geophysical	21
MJ Systems	25
MBC Well logging	21
Murfin Drilling Company, Inc	21
Neuralog	18
PARAGON Geophysical Services, Inc	13
Professional Directory	19-20
Sterling Seismic Services	18
Sunrise Oilfield Supply	21
TGS-NOPEC Geophysical Company	2
Tomcat Drilling	21
TRES Management	12
Trilobite Testing	6
Walters Digital Library	15
Weatherford	27
Well Enhancement Services, LLC	12

### ADVERTISER'S RATES: 2012

<b>B&amp;W</b> \$2,000 \$1,080	Color \$2,500 \$1,325
\$480	\$525
\$1,000	\$1,500
\$540	\$825
\$225	\$350
\$600	\$900
\$325	\$525
\$150	\$250
\$300	\$500
\$175	\$325
\$75	\$185
usiness Card)	
\$90	\$180
	\$2,000 \$1,080 \$480 \$1,000 \$540 \$225 \$600 \$325 \$150 \$300 \$175 \$75 usiness Card)

For one-time ads, call Rebecca at 316-265-8676

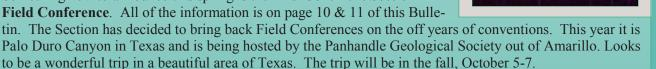
### From The Manager

Dear Members,

We now have on our production floor, a 44 inch color scanner and a 44 inch color plotter. Our plotter uses pigmented ink, so no fading over time. We have been scanning in old maps for members and they come out looking better than the originals! If you have large cross-sections, bring them in or email your files and we can handle the job now. We are very excited to offer our membership this service. See photos of these units on page 6.

One of the first things we scanned was a colored Betty Kellet cross-section. We have those for sale for \$50.00, printed out and ready to hang or frame.

What a beautiful spring we have been having (minus the tornado of course). Something new to announce this spring is the **Mid-Continent Section Field Conference**. All of the information is on page 10 & 11 of this Bulle-



In June we will be holding the **Annual KGS Golf Tournament. Friday, June 22nd** to be exact. Back at Hidden Lakes course in Derby. Registration form is in this Bulletin and on our web page.

Would anyone like to become the newest editor of the Bulletin? Sal Mazzullo has had this role for several years now and would like someone else to take it over. I have put myself as interim editor in hopes that one of you would come forward and volunteer for this position. I do the physical work of putting the Bulletin together but I need someone to chase down some good papers for articles. Please consider.....!

Respectfully submitted,

Rebecca Radford

Manager

Let Us Print Your Geo Reports

And Save Your Time For Finding More Oil & Gas

Top Quality Color Printing For Our Membership

Email your files to: <a href="mailto:tammy@kgslibrary.com">tammy@kgslibrary.com</a>

### ON THE ROCKS: PALO DURO CANYON

### INAUGURAL AAPG MID-CONTINENT SECTION FIELD CONFERENCE HOSTED BY THE PANHANDLE GEOLOGICAL SOCIETY IN AMARILLO. TEXAS

On behalf of the AAPG Mid-Continent Section and the Panhandle Geological Society, I invite you to join us in Amarillo, Texas for "ON THE ROCKS—PALO DURO CANYON" on October 5-7, 2012. Showcasing this three-day field conference will be a hiking tour of one of the most spectacular geologic laboratories in Texas, where you will explore the Permo-Triassic fluvial depositional sequences of Palo Duro Canyon, consisting of colorful sandstones, shales, and evaporites. Also featured will be a short course, technical sessions, and a beautiful sunset dinner in the Canyon. Highlighting the conference will be speakers and field trip leaders that include prominent AAPG members Ted Beaumont, Lee Krystinik, and George Asquith. An optional tour of the Panhandle-Plains Historical Museum in Canyon, Texas will wrap up the conference on Sunday morning and provide you the opportunity to see a renowned exhibit of the historical oil and gas industry in the Texas Panhandle. We hope you can join us!

John V. Miesse, General Chairman

#### FIELD CONFERENCE SCHEDULE

#### FRIDAY OCTOBER 5TH

AFTERNOON (starting at 2:00 pm)

- Optional Short Course "Wireline Logging Yesterday and Today"
   Bob Mitchell and ThruBit Logging
- Poster Session and Icebreaker

#### EVENING

Technical Session – Featuring Ted Beaumont and Lee Krystinik

#### SATURDAY OCTOBER 6TH

ALL DAY

- Palo Duro Canyon Hiking Field Trips
- Sunset Dinner at Palo Duro Canyon Pavilion
- Historic Panhandle Oil Field Film Presented by Panhandle Plains Historical Museum

### SUNDAY OCTOBER 7TH

MORNING

Optional Tour of Panhandle Plains Historical Museum


#### REGISTRATION INCLUDES

- Field Conference Guide Book Including Road Log and Hiking Trip Logs
- USB Drive of Field Guide Book with several geologic papers included as a bonus
- Optional Short Course
- Icebreaker
- Lunch and BBQ Dinner in Palo Duro Canyon
- · Transportation to and from Palo Duro Canyon

#### COMPLETE GUEST/SPOUSE ACTIVITIES WILL BE OFFERED AS WELL!

- Tour of the American Quarter Horse Museum
- Lunch on Historic Route 66 and Antique Shopping
- Cadillac Ranch
- . Driving Tour Through Palo Duro Canyon
- Sunset Dinner with Field Conference Participants at Palo Duro Canyon

Continually updated information at www.mcsfieldconference.com, or send your inquiries to info@gemworldevents.net.



## WOULD YOU LIKE TO INCREASE YOUR PRODUCTION AT A FRACTION OF THE COST OF HORIZONTAL DRILLING?



Well Enhancement Services, LLC is jetting laterals utilizing new technology and coiled tubing. We now have the ability to place hundreds of gallons of acid hundreds of feet away from the well bore. This allows us to not only enhance existing production but to produce reserves previously unreachable. It has established itself by repeatedly increasing production in both new and existing wells. Contact us for more information, questions or to schedule your next well with WES.



"Tap into success.....with WES"

### **Please Contact Us:**

Phone: (785) 625-5155 Fax: (785) 625-4151 Field: (785) 259-4638

wesofhays@hotmail.com Box 87, Schoenchen, KS 67667



MANAGEMENT INC.

7011 North Robinson Oklahoma City, OK 73116

405-842-7888 Phone • 405-842-7885 Fax

www.tresmanagement.com
Email: tres@tresmanagement.com

Providing engineering, planning, and site supervision services for all phases of the oil & gas operations:

Drilling, completion, workover, and facilities

Current activity includes providing engineering and supervision on horizontal projects in the Mid-Continent, Rocky Mountain, and Gulf Coast regions.







## Security for AAPG Members & Their Families Through Group Insurance

Life Health Dental Disability Auto and Homeowner Supplemental Plans

AAPG's GeoCare Benefits Insurance Program P. O. Box 9159 Phoenix, AZ 85068-9159 800-337-3140

E-mail: geocarebenefits@agia.com www.geocarebenefits.com

### About AAPG's GeoCare Benefits Insurance Program

As part of its membership benefits, AAPG is pleased to sponsor in the GeoCare Benefits Insurance Program, along with ten other professional associations. The GeoCare Benefits Program has been in existence since 1962 and offers insurance plans which have been tailored to the needs of association members.

The Program offers auto/homeowner, medical, term life, disability, dental, long term care, and several supplemental plans. It also offers an annuity buying service and an ID theft assistance program. One of the major advantages of these plans is their portability, for insured members may keep their coverage regardless of whether they are employed, work as independents, or are between jobs.

New members of AAPG under age 50 and employed are initially provided with two types of coverage at no cost to them or to AAPG. The first is \$30,000 of Term Life coverage provided for the first twelve months of membership; the second is a \$600 monthly Disability Income benefit, provided for the first six months of membership. At the close of the no-cost period, members have the option to retain the coverage by paying the premium or allowing it to lapse. New members who are students are provided with the Term Life insurance benefit.

The Program is overseen by the Committee on Group Insurance which takes its responsibility to the members very seriously. AAPG member Terry Hollrah chairs this Committee.

More information about AAPG's GeoCare Benefits Program, including the Plan descriptions, rates, and applications, may be found at <a href="https://www.geocarebenefits.com">www.geocarebenefits.com</a> or by phone at 800-337-3140.

## Kansas Geological Foundation Video / DVD Collection

The KGF has an extensive collection of videos available for check-out at no charge.

Only pay for shipping back.

These are ideal for classroom or general public viewing.

See the web for titles & descriptions www.kgfoundation.org

Call 316-265-8676

Ask for Janice to check out videos



~The TOP CHOICE for 3D SEISMIC~

John H Beury III ~ Pres John Aguilar ~ Op. Mgr.

PHONE (316) 636 - 5552 FAX (316) 636 - 5572

3500 N. Rock Rd., Bldg 800, Suite B Wichita, KS 67226

paragon@paragongeo.com

### **Kansas Geological Society Board Minutes**

March 13, 2012 - Mr. Scribner called the meeting to order at 11:36 AM.

- A. <u>Treasurer's Report</u>- Rebecca Radford presented Rocky the Treasurer's report for February 2012.

  Doug Davis moved to accept the Treasurer's report as presented. Dave Clothier seconded the motion and the motion passed unanimously.
- B. <u>Manager's Report</u>- Mrs. Radford presented the Manager's Report for February 2012. Monthly income was \$54,066.90 and expenses were \$46,602.83, making the profit \$7,464.07 for the month.

### **OLD BUSINESS**

- A. KGS might have a booth at the SW Section Meeting Middle of May 2012, Cost \$650.00 (Table only).
- B. Equipment Search update. Salina Blue Print Cannon IPF 8300S available for lease. Purchase of additional Neuralog Printer.

  Doug Davis moved Lease the new Plotter and purchase additional Neuralog Printer. Seconded by Dave Clothier. Vote Passed.

#### **NEW BUSINESS**

- A. Potential new hire for Integration Project KGF, and for the KGS to provide Medical Insurance. **Dave Clothier Moved to do such, Doug Davis Seconded. Vote passed.**
- B. 2012 AAPG Long Beach Conference: 4 Students for Wichita State University want to attend. Doug Davis indicated we should spread the word in an effort to obtain donations to assist with their expenses.
- C. An idea of having an On-Line Membership Directory for KGS Members Only was presented.

Respectfully submitted by Robert P. Bayer II, Secretary

April 10, 2012 - Mr. Scribner called the meeting to order at 11:39 a.m.

#### FINANCIAL REPORT/MANAGERS REPORT

- A. Treasurer's Report- Rebecca Radford presented Mr. Milford's Treasurer's report for March, 2012. Two Accounts will mature in June 2012, it was recommended to move the money from these accounts to the INTRUST account at maturity. Motion was made to accept recommendations and passed. Tim Hellman moved to accept the Treasurer's report as presented. Doug Davis seconded the motion and the motion passed unanimously.
- B. Manager's Report- Mrs. Radford presented the Manager's Report for March, 2012. Monthly income was \$75,931.16 and expenses were \$48,936.16, making the profit \$26,995.00 for the month. Summary of KGS Membership: 703 Members, 175 Paper Library Members, and 225 Digital Library Members at end of March, 2012.

#### **OLD BUSINESS**

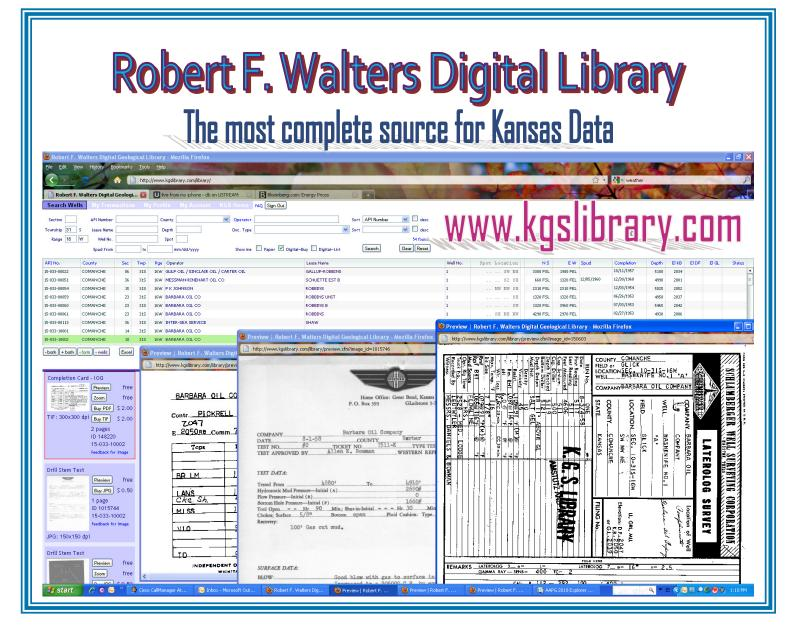
- A. Kansas Geological Foundation Annual Spring Mixer May 23, 21012 from 4:30 to 8:00 p.m. hosted at the Petroleum Club.
- B. New Equipment: 42" Context Color Scanner, and 44" Cannon Plotter utilizing non-fading ink. Monthly cost for equipment \$341.00 will be a profit center for the KGS
- C. WDL User Agreement Accepted as written
- D. Switch from Cyber Source to Pay Pal complete

### **NEW BUSINESS**

- A. June and July 2012 Board Meetings will be conducted by e-mail.
- B. A page will be devoted in the May-June KGS Bulletin to the Mid-Continent Section for the upcoming Field Conference to pro mote the event.

Respectfully submitted by Robert P. Bayer II, Secretary





### Report on American Association of Petroleum Geologists Annual Meeting

The annual meeting was held in Long Beach, California with a good representation of KGS geologists and other geologists from the Mid-Continent area.

Attending were Wes Hansen, Orvie Howell, Doug Davis, Ernie Morrison, Rex Buchanan, Lynn Watney, Joel Alberts, Jerry Honas, Kent Scribner, Gary Sandlin, and Mike Maroney.

Also attending were Wichita State students: Kyle Day, Clark Gilbert, Jan Warusavitharana, and Mozhdeh Mobayen. Their attendance was the result of a fund raising campaign by Doug Davis and Ernie Morrison.

Ernie also chaired the Mid-Continent section meeting also attended by Doug Davis and Doug was a delegate to the Hose of Delegates meeting on Sunday.

Among the attendees were several Ex-Presidents of the KGS including: Dr. LynnWatney, Doug Davis, Orvie Howell, and Ernie Morrison as well as the current President, Kent Scribner. Dr. Watney spent most of his time helping to man the Kansas Geological Survey's booth.

### Memorial - Graham Curtis



After returning from WWII to his home town Redfield, Iowa, where he had enjoyed hunting and exploring, he expanded this love by pursuing Geology. He attended Cornell College then completed his studies and the University of Iowa. He felt the Hawkeye mascot suited him well. Kennecott hired him and sent him to Montana and it was in Billings, his friend Bob Brady set him up with a blind date - skiing at Grizzly Peak in Red Lodge, MT. A bright, beautiful brunette named Barbara didn't care for him much. When they reached the top of the chairlift and he took off on his own, leaving her to very slowly make her way down by herself. Thinking him obnoxious her mind was changed after he took her to dinner to the Skyline Club, fanciest restaurant in Billings. Graham was truly smitten when she crashed his 32' Ford into a local lamp post and he had to pay the city for replacement. In years to come with many visits to Billings with his children he would always find time to drive by the lamp post and declared he owned it.

Graham's keen since of humor reared it's head in many ways, but one trick that gave him endless pleasure wherever he lived, was epoxying a nickel, dime, or quarter (inflation) on the sidewalk outside of his office window, our front porch, or driveway and watched people trying to pick it up. Or who could forget his unofficial club "big deals that went nowhere" and gave printed cards to friends, who like himself had at least two big deals that bellied up. It was a dubious honor to receive one of these cards!

Throughout his life, Graham thrived when deeply involved in projects of any sort. His love of the west and it's early history of exploration manifested itself into a 375 print collection of the 19th century of the expedition artist. This art show -"Saga of the American West in Prints" enjoyed numerous museum exhibitions, newspaper write ups, and accolades as the only collection of its kind in existence. It's last showing was January-April 2011 at the Arvada Center of arts and humanities. The center would love to acquire it and we hope this will come to pass.

After 25 yrs with Gulf Oil, residing in Kansas, Nevada, Utah, Louisiana, Wyoming, and finally Colorado. Graham began Gold Cup Exploration in 1977. He had finally made it back to his beloved Rockies and he intended to stay.

Graham had a deep rooted integrity and sense of responsibility. Our family only recently learned Graham had spent many, many, long hours at the School of Mines researching and obtaining accurate longitude and latitude enabling his friend Lindsey Maness, to create accurate maps of Afghanistan, Iraq and middle eastern countries providing safe passage for our troops and military convoys. These maps, sent via computer right to the humvee's and laptops of our troops, display possible ambush points, communication blackout and availability points. Mr. Maness told us that without Graham's effort, none of these precision maps would have been possible and Graham probably saved 100's if not 1000's of lives. Graham, believing this to be his duty, never mentioned this work, not even to his wife Barbara.

Graham and Barbara spent almost 60 full years together, rarely leaving each others side. They traveled to China, Japan, Turkey, Greece, Poland, Italy and Britain. Dad thought he would kill them both trying to navigate the back roads and hedge rows of England and Scotland during a month long road trip planned by Barbara.

Graham spent his life trying to solve the energy needs of our country. Gathering friends together, he believed collaboration of these bright minds could resolve the challenges we face, and create a better future. He fought against big government involvement, crying "GFOG- Gut Full of Government". On New Year's Day he made a yearly trek to the confluence of the South Platte and Cherry Creek, to drop in a symbolic tea bag and speak of freedoms lost and his ideas for combating future encroachment.

Graham would be pleased and honored if some young geologist would take up the torch and continue his fight against unfair policies and regulations with science, knowledge and perseverance.





### Earth Day 2012 -by Mike Dealy

Efforts by the Kansas Geological Society, Kansas Geological Foundation and the Kansas Geological Survey, were successful with entering and staffing an educational exhibit during Boeing Earth Day, April 19, 2012, Wichita, Kansas. The goal of the exhibit was to educate students about: 1) the Rock Cycle, and 2) How rock is recycled.

Boeing officials advised attendance at the event was nearly 7,000, up about 500 from last year. Weather cooperated somewhat this year with no rain, partly cloudy and windy conditions.


Attendance at the exhibit was about the same as last year with nearly 1,500 students visiting the exhibit. Exhibit attendance was a result of the exhibit's working model of a volcano and hands-on rock samples, see exhibit images <sup>(1)</sup>. Exhibit volunteers distributed approximately:

- 1) 1,000 recycle, reuse and reduce pencils
- 2) 25 Rock Cycle lesson plans for educators
- 3) 160 Geologic time bookmarks
- 4) 50 Rock sample trays for educators
- 5) 15 USGS plate boundary maps for educators
- 6) 150 KGS geologic map of Kansas post cards
- 7) 25 KGS generalized geologic map of Kansas for educators
- 8) 50 Continental drift sheets for educators
- 9) 50 geologic posters for educators

Special thanks to: Kent Matson, Matson Geological Services; Tom Hansen, Bittersweet; Chuck Brewer, GSI; Bob Cowdery, Kansas Geological Foundation, Ernie Morrison, Mull Drilling; Debbie Fitzgerald, Kansas Geological Foundation, and Doug Davis, Kansas Geological Society



### ARISING FROM THE PETROLEUM INDUSTRY, A REALISTIC, COMPREHENSIVE, NEW LOOK AT STRUCTURAL GEOLOGY



Applied Geophysics, Inc. 661 South 400 East Salt Lake City, UT 84111 info@applgeo.com 801/328-8541 www.appliedgeophysics.com 90 examples of reactivated basement fault control on later structure (basement faults are mapped by magnetics)

90 quotes from other geologists who have also mapped basement fault control

Emphasis on Oil & Gas Exploration

Comments on Precambrian Geology
Comments on current practice in magnetics

263 pages, 158 figures

\$50.00 (Plus Shipping) Experience, Integrity, Innovation...



SEISMIC SERVICES, LTD.

www.sterlingseismic.com

Renegade Seismic Studio Refraction Statics Z-White Spectral Enhancement Tsunami Pre-Stack Time Migration

Projects from one square mile "Postage Stamp" 3Ds to the 1,100 square mile nine 3D merge through PSTM we completed in 2006, no project is too small or too big. All projects are given the same attention to detail that we have become known for.

Structural or stratigraphic, we've got the experience to provide you with a superior dataset.



303-347-9011

### **Reliable Log Printing**

Neuralog provides purpose-built well log printing solutions. Setting the standard for reliability and efficiency in the industry; automatically load, print top of form, cut and stack every log. Included NeuraViewPE provides viewing, editing and printing of industry standard log formats. A demo will show you why companies all over the world have chosen Neuralog.



- Automated paper handling
- Top of form log prints
- NeuraViewPE included
- One year warranty included
- Unsurpassed support



NeuraJet17

www.Neuralog.com



© 2011 • Neuralog • www.neuralog.com • 1.281.240.2525 • 1.800.364.8728



### PROFESSIONAL DIRECTORY

### Kirk Rundle

Consulting Geophysicist

3D Seismic Design, Acquisition to Processing QC., Interpretation and Analysis, Subsurface Integration 7340 W. 21st. N., Ste. 100 Wichita, Kansas 67205

Office: 316-721-1421

Fax: 316-721-1843

Email:kirk@rundlegeo.com

### GeoCe¶tified, LLC

Professional Geological Services Hydrocarbon Detectors and Geologist Onsite 24/7

Phone: (913) 441-2311 • Cell: (913) 544-7527 www.geocertified.com

Tel.: (972) 712-9036 Fax: (972) 712-0258 Cell: (214) 223-1784

> LANG J. FUQUA Certified Petroleum Geologist

> > 4201 Tanglewood Ln. Frisco, Texas 75035

### WESLEY D. HANSEN

Consulting Geologist

Well site Supervision Geologic Studies 212 N. Market, Ste 257 Wichita, Kansas 67202 Off: (316) 263-7313 Mobile: (316) 772-6188



MAILING ADDRESS 1199 N. PONDEROSA RD. BELLE PLAINE, KS 67013 PHONE

RES.: (316) 522-7338 MOBILE: (316) 706-6636

EMAIL: KKESSLER1 199@AOL.COM

### KGJ ENTERPRISES

Contract Oil & Gas Accounting & Office Management

Kathryn G. James, MBA 4278 SW 100th ST. Augusta, KS 67010 (316) 775-0954 (316) 250-5989 kgjames@onemain.com

#### ROGER L. MARTIN

Independent Petroleum Geologist

200 E 1st St, Ste 405, Wichita, KS 67202

Office 316-833-2722 Cell: 316-250-6970 KS Field Cell: 316-655-1227 Fax: 316-425-3829 Email: rogermartingeo@yahoo.com

#### ALFRED JAMES III

Petroleum Geologist Kansas - Colorado - Utah

200 W. Douglas, Ste. 525, Wichita, Kansas 67202

SIPES # 1111 Office (316) 267-7592 alfred.james55@yahoo.com

#### M. Bradford Rine

Honorary Life Member—Kansas Geological Society

Licensed Geologist—KS. #204 Registered Professional Geologist—Wyo. # 189 Certified Geologist—A.A.P.G. # 2647 S.I.P.E.S. # 1584 S.P.E. #109833-4

PROSPECT EVALUATION • PROSPECT GENERATION
WELLSITE SUPERVISION • EXPERT TESTIMONY • OPERATIONS
PROPERTY EVALUATION • RESERVOIR STUDIES
DRLG./COMP. CONSULTATION

Suite 415 100 S. Main Wichita KS 67202

Office: (316) 262-5418 Fax: (316) 264-1328 Cell: (316) 250-5941



Paul Gunzelman President/Geologist

Wichita, Kansas 316.634.6026 email p.gun@sbcglobal.net

### MELLAND ENGINEERING, INC.

Petroleum Engineering & Geological Consulting

James E. Melland, P.E., P.G.

President

Office: (620) 241-4621 Fax: (620) 241-2621

jamesm@mellandengineering.com www.mellandengineering.com

P.O. Box 841, McPherson, KS 67460

Your AD would look really good here!!

19

#### PROFESSIONAL DIRECTORY

### Blue Ribbon Drilling, LLC

PO Box 279, Dewey, OK 74029

Phone and Fax: 918-534-2322
John's Cell Phone: 918-440-9639
Larry's Cell Phone: 918-440-9638
Jeff's Cell Phone: 918-440-9647
Email: johnrountre@bratco-operating.com

### PLAINSMEN LAND LLC

Cash available for lease acquisition Supporting Oil & Gas Prospects

Dan Earl Duggan Steve Meese 817.347.9300 405.820.2442 danearl@dxwells.com smeese3105@yahoo.com



### **Geotech & Design Services**

7171 Highway 6 North, #202 Houston, Texas 77095 Data digitizing, drafting & computer graphics

GDS

Tel: (281) 858-7100 Fax: (281) 500-8534

heather.wilson@geotechmap.net

**Heather Wilson** 

Account Manager

www.geotechmap.net



Satellite Data Processing and Analysis
Oil & Gas Exploration

Consulting Expert Witness Training & Seminars www.davekoger.com David G. Koger 3152 Waits • Ft. Worth, TX USA 76109-2330 817-921-6825 (RITS) DKoger@aol.com



### 

## We Invite You To join

### Kansas Geological Foundation

\$50.00 membership is tax deductible

Call 316-265-8676

Or send checks to: Kansas Geological Foundation 212 N. Market, Ste. 100 Wichita, KS 67202

### **The Following Are For Sale**

The Kansas Geological Foundation is offering electric logs on microfiche for sale. This data is from 9 western states. The microfiche will be sold as is, in bulk, by state (no cherry picking). Prices are proportionate to the number of fiche available.

### Prices are firm, you haul or pay shipping

Utah (~20,000 logs) - \$200.00 Colorado—\$25.00 S. Dakota—\$50.00 New Mexico—\$50.00 Idaho—\$25.00 Arizona—\$25.00 Oklahoma—\$25.00

WE ALSO HAVE SOME CARD FILE SETS AND OUT OF STATE DATA COMING AVAILABLE.

CALL FOR MORE

INFORMATION

316-265-8676

### **WESTERN KANSAS SOUTHERN NEBRASKA**



### **EASTERN COLORADO OKLAHOMA & TEXAS PANHANDLES**

### 10 Well Service Rigs & **Roustabout Services**

For contract information, please contact: Alan Hays, Well Service Sprvsr.


East Highway 24—Hill City, KS 67642

785-421-2103 or 785-567-8739 (cell)

### 10 Drilling Rigs

For contract information, please contact: Blaine Miller / Drilling Department 316-858-8607 (Direct) or 316-267-3241

250 N. Water #300-Wichita, KS 67202





Southwest Kansas • Oklahoma & Texas Panhandles

Tim Sanders 316-259-1652 Cell

tjsanders@tomcat.kscoxmail.com

316-262-8554 phone

100 S. Main, Suite 508 Wichita, KS 67202

**Great Bend** (620) 793-5861

**Ness City** (785) 798-3843 Medicine Lodge (620) 886-5926



Acidizing Available at Medicine Lodge District

Russell (785) 483-2627

Oakley (785) 672-3452

### **Lockhart Geophysical Company**

Call (303) 592-5220 FAX (303) 592-5225 Or E-mail lockden@xpert.net

> 2D & 3D Seismic Acquisition Vibroseis Specialists



JAPEX GDAPS-4 Distributed System

We'll give you seismic excellence

### MBC

WELL LOGGING & LEASING **UNMANNED GAS DETECTORS** 

MUD LOGGING CERTIFIED INSTRUMENT TECH SERVING THE KAN-O-TEC AREA SINCE 1990

**AUSTIN GARNER** 

MARLA GARNER

24-HOUR PHONE (620) 873-2953 MEADE, KANSAS



With Pump Shop Offering New & Used

Pipe, Equip. & Fittings

Employee Owned

**New Office** 

Hugoton, KS

620-428-6604

**STORES** 

Ness City, KS 800-589-5733

El Dorado, KS 316-321-9323

Garden City, KS

877-976-1700

Spivey, KS 316-532-5261

McCook, NE

**FULL LINE SUPPLY STORE** SALES OFFICES

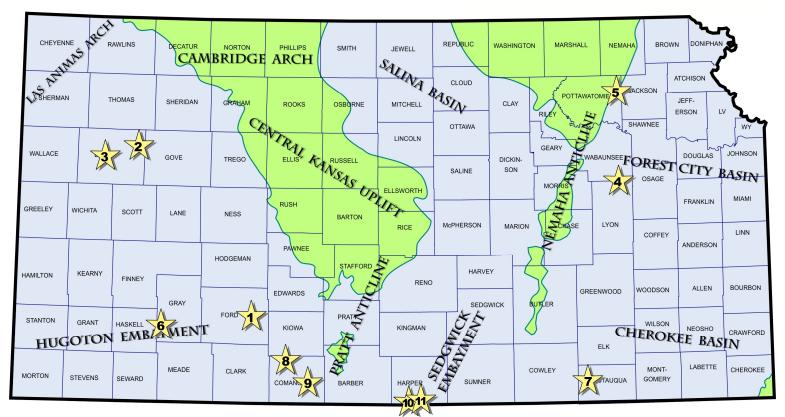
Wichita, KS

800-777-7672

Great Bend, KS 316-792-3130

### **Exploration Highlights**

### By John H. Morrison, III Independent Oil & Gas



- (1) Ritchie Exploration, Inc., Wichita (KS), has discovered a new gas reserve at a remote wildcat site located about three and one-half miles northwest of Ford city limits in Ford County. New discovery was made at the #1 Henry 18-BC which was drilled by Murfin Drilling tools in approximately NE NW SW in section 18- T27s- R22W. The 5,320 ft deep well is producing gas from an undisclosed formation and production volume is confidential. Discovery site lies over three miles northeast of known Mississippian gas production in the Steele field, as well as Cherokee and Mississippian gas production in the Konda West and Konda North fields respectively. The new field has been named Fox Ridge.
- (2) Elsewhere, Ritchie Exploration, Inc., Wichita (KS), has established the new Sky Chief oil field in Logan County, almost three miles northeast of nearest production in the Younkin North oil field. The #1 Engel 1-A was drilled to a total depth of 4770 ft at site in approximately SW SE NE in section 1- T12s- R32W, or six and one half miles southeast of Oakley, Kansas. No details have been released regarding the pay zone. Mississippian formation was the primary focus of exploration, however the Lansing-Kansas City and Cherokee formations have also produced oil in the immediate vicinity.
- (3) Wold Oil Properties, Casper (WY), is producing Lansing-Kansas City oil at the rate of 8 barrels of oil per day, no water, at the #1-2 Siruta new pool discovery in Logan County. The wildcat well is producing 36 degree gravity crude from the Altamont limestone member of the Marmaton Group through perforations shot from 4,272 to 4,278 ft. Total depth is in the Mississippian formation at 4,708 ft. The well establishes the Fantasia South pool. The Siruta wellsite is located in approximately NE SW SE in section 2- T13s- R35W, about two

- and one-quarter miles north of Russell Springs, Kansas. Lansing-Kansas City oil production is noted in the Fantasia field that lies slightly over one mile north of Wold's new discovery. Closest Marmaton production lies about four and one half miles away in section 35- T12s- R35W in the Winona field. The Winona pool produced over 111,500 barrels of oil from the Fort Scott member from 1978 to 1983 when production was abandoned.
- (4) John O. Farmer, Inc., Russell (KS), has a new Simpson Sand oil discovery in Wabaunsee County, northeastern Kansas. The #1 Waugh 'B' is on pump producing an undisclosed amount of crude at site located in approximately NE NW SW in section 18- T15s- R12E, or eight miles southwest of Eskridge, Kansas. Ron Gulick Drilling tools were used to drill the well to a rotary total depth of 3,130 ft. Discovery site lies slightly over one mile south of known Simpson production in the Waugh field.
- (5) Daystar Petroleum, Inc., Eureka (KS), selected a remote drill site in Pottawatomie County that is situated nearly three and one-half miles southwest of the Casey (Viola) oil field. The #1-19 Pfrang was drilled to a total depth of 3,398 ft in approximately SW SW SW in section 19- T7s- R12E. The result was the discovery of Viola oil deposits and the establishment of the Noxie oil field. Daily production volume remains confidential. Field area is located five miles southeast of the town of Onaga, northeastern Kansas.
- (6) American Warrior, Inc., Garden City (KS), has successfully established new Morrow oil production in southwestern Gray county with the completion of their #2-17 Shadow. The new Shadow pool discovery well is on pump at an


undisclosed production rate at site located in approximately NE SE NW in section 17- T28s- R30W, or five miles north of Copeland, Kansas. Operator used 3-D seismic to locate the new reservoir which is situated nearly one mile south of other Morrow wells in the established Renegade Southwest field in sections 8 and 9. This is the fourth successful Morrow producer for American Warrior in Gray County. The first well was completed in 2005 in the McQueen field in northern Gray County. In November last year the firm added another oil producer to the McQueen field. The same month American Warrior completed a Morrow producer in the Cecil field, north of the McQueen field. American Warrior discovered the Cecil field in 2005 with Mississippian oil.

- (6) R & B Oil & Gas, Attica (KS), has successfully washed down the #A-1 Bock "show hole" that was plugged and abandoned in 2003, then completed the wildcat well for 20 barrels of oil, 160 barrels of water and 10 Mcf gas daily in Reno County. The well was originally drilled to a total depth in the Viola at 4275 ft. R & B cleaned out the old hole and ran production casing to 4146 ft. Perforations were shot in the Mississippian formation from 3924 to 3934 ft. Top of the Mississippian Chert was logged at 3922 ft. The new Goose Creek pool discovery is situated over one and one-half miles east of the established Lerado field, or eight miles southeast of Langdon, Kansas.
- (7) Nadel & Gussman LLC, Tulsa (OK), is producing an unknown amount of crude oil from the first of six horizontal well prospects that have been staked and/or drilled in Chautauqua County, eastern Kansas. The #1-A (7-33-9H) Fulsom Ranch, spotted in the NW/4 of section 7- T33s- R9E, is producing oil from the Mississippian limestone at site located over three-quarters mile northeast of established Cherokee (Cattleman Sand) oil production in the Cloverdale field. Several dry holes separate the two producing areas. The well was drilled to a measured depth of 5502 ft. No other details have been released. Wellsite lies about six miles northeast of Cedarvale, Kansas. The new field has been Cloverdale Northeast.
- **(8) SandRidge Exploration & Production LLC**, Oklahoma City (OK), is preparing to begin completion work soon on four recently drilled horizontal wells in **Comanche** and **Harper** counties, southern Kansas. Four and one half inch production liner is in place and logs are currently being run to further evaluate shows. The wells will test Mississippian limestone potential reserves. In Comanche County, the #1-30H Larry was drilled to a true measured depth (TMD) of 9527 ft in the N/2 NW NW NW of section 30-T31s-R19W. The nearly 4800 ft long lateral ran in a southerly direction in the SW/4 of the same section. True vertical depth (TVD) is 5186 ft. The well is part of the Arlie field, located about five and one-half miles northwest of Coldwater, Kansas.
- (9) The 1-34H Sarah has just finished drilling in the NW NE NW NW of section 34- T33s- R17w, also in Comanche County. The Beals pool development well was drilled to a TVD of 5116 ft and reached a TMD of 9707 ft. Bottom hole location of the lateral was due south in the SW/4 of the same section. Well site is located about twelve miles southeast of Coldwater, Kansas.
- (10) In Harper County, SandRidge drilled a wildcat well over six miles from closest established production in the vicinity. The #1-14H Lit Trust, spotted in approximately S/2 S/2 SW SW of section 14- T35s- R8W, was drilled to a TVD of 4857 ft and a TMD of 9880 ft. The lateral extended in a northerly direction into the SW/4 of section 11. The well lies less than a mile east of the Waldron city limits.
- (11) Finally, the #2-17H Bernice has completed drilling operations in section 17- T35s- R7W, Harper County. The well was drilled at a surface location in approximately SW SE SW SW and ended at a lateral bottom hole location to the north in the NW/4 of section 8. TVD was reached at 4850 ft and TMD was 11,132 ft. The well is part of the newly established Okan field, near the Oklahoma line. Well site lies four miles east of Waldron, Kansas.



### KGS Golf Tournament Hidden Lakes Course—Derby, KS Friday, June 22nd





### Kansas Geological Foundation

Web Site: www.kgfoundation.org

212 North Market Wichita, Kansas 67202

A not-for-profit educational and scientific corporation

### **GOALS:**

- promote geology and earth science
- preserve geological records
- establish memorials and endowments
- support field trips and seminars
- financial aid and grants to students

### PLEASE HELP SUPPORT THE FOUNDATION

## Kansas Geological Foundation Services

The Kansas Geological Foundation provides the following services as a part of the organization's commitment to educate the public regarding earth science.

### Speaker's Bureau

A list of speakers available to talk about various aspects of geology may be obtained by contacting Janice Bright at the KGS Library, 265-8676. This service is free to the public.

### DVD/Videotape Library

The KGF maintains a DVD & videotape library focused primarily on the various fields of earth science. These tapes may be checked out without charge by the public. To obtain a list of tapes, please contact the KGS Library, 212 N. Market, Ste. 100, Wichita, KS 67202, or call Janice Bright at 265-8676.

The Kansas Geological Foundation was founded in March, 1989 as a not-for-profit corporation under the guidelines of section 501(c)(3) of the tax code to provide individuals and corporations the opportunity to further the science of geology. It is dedicated to providing charitable, scientific, literary and educational opportunities in the field of geology for the professional geologist as well as the general public.

KGF can receive in-kind donations through which the donor may receive a tax deduction. Of equal importance, the KGF provides the financial resources to sort, process and file this data at the KGS library. If you have a donation to make, please contact the KGF at 265-8676.

Your tax-deductible membership donation helps to defray the cost of processing donations and to support public education programs about the science of geology. Annual membership begins at \$50.00 per year. Donations of \$100.00 or more are encouraged through the following clubs:

Century Club	\$ 100 to \$ 499
\$500 Club	\$ 500 to \$ 999
Millennium Club	\$1000 to \$5000
President's Club	\$5000 and over

Kansas Geological Foundation Invites you to attend

# The 17th Annual Spring Mixer

Wednesday, May 23, 2012

At the Wichita Petroleum Club
9th floor of the
Bank of America building
(Broadway & Douglas)






Free Beer, Wine, Soda & Hors D'oeuvres Come Join In the Fun, Food & Libations!

Everyone is welcome !!!!!

You don't have to be a member of the Foundation or the Society or even a geologist to attend!

Please join us on Wednesday,
May 23rd
and bring your spouse,
friends & colleagues.

Encourage others to join!!!!!!



### **Kansas Geological Foundation Memorials**

KGS Member	<b>Date Deceased</b>	Memorial Established	KGS Member	<b>Date Deceased</b>	Memorial Established
Dan Bowles	09/89	1990	Jerold E. Jesperson	06/01	2001
John Brewer	10/89	1990	William A. Sladek	06/01	2001
George Bruce	08/89	1990	Harlan B. Dixon	06/01	2001
Robert Gebhart	01/90	1990	Edward B. Donnelly	08/01	2001
Ray Anderson, Jr.	11/90	1990	Richard P. Nixon	02/02	2002
Harold McNeil	03/91	1991	Robert W. Frensley	12/01	2002
Millard W. Smith	08/91	1991	Gerald W. Zorger	01/02	2002
Clinton Engstrand	09/91	1991	Don L. Calvin	03/02	2002
M.F. "Ted" Bear	10/91	1991	Claud Sheats	02/02	2002
James & Kathryn Gould	11/91	1991	Merle Britting	2002	2002
E. Gail Carpenter	06/91	1993	Harold Trapp	11/02	2002
		1992			
Benton Brooks	09/92		Donald M. Brown	11/02	2003
Robert C. Armstrong	01/93	1993	Elwyn Nagel	03/03	2003
Nancy Lorenz	02/93	1993	Robert Noll	09/03	2003
Norman R. Stewart	07/93	1993	Benny Singleton	09/03	2003
Robert W. Watchous	12/93	1993	Jay Dirks	2003	2003
. George Klein	07/94	1994	J. Mark Richardson	02/04	2004
Harold C.J. Terhune	01/95	1995	John "Jack" Barwick	02/01	2004
Carl Todd	01/95	1995	Richard Roby	03/04	2004
Oon R. Pate	03/95	1995	Ruth Bell Steinberg	2004	2004
R. James Gear	05/95	1995	Gordon Keen	03/04	2004
Vernon Hess	06/95	1995	Lloyd Tarrant	05/04	2004
E. K. Edmiston	06/95	1995	Robert J. "Rob" Dietterich	08/96	2004
Jack Rine	07/95	1995	Mervyn Mace	12/04	2004
Lee Cornell	08/95	1995	Donald Hoy Smith	04/05	2005
ohn Graves	10/95	1995	Richard M. Foley	06/05	2005
Wilson Rains	10/95	1995	Wayne Brinegar	06/05	2005
Heber Beardmore, Jr.	09/96	1996	Charles B. Moore	09/96	2005
Elmer "Lucky" Opfer	12/96	1996	Jack Heathman	05/06	2006
Raymond M. Goodin	01/97	1997	Charles Kaiser	09/06	2006
Donald F. Moore	10/92	1997	Rod Sweetman	08/06	2006
Gerald J. Kathol	03/97	1997	Karl Becker	10/06	2006
James D. Davies	08/88	1997	Frank Hamlin	10/06	2006
R. Kenneth Smith	04/97	1997	Marvin Douglas	12/06	2006
Robert L. Dilts	05/97	1997	Robert W. Hammond	04/07	2007
Delmer L. Powers	06/72	1997		04/07	2007
			Eldon Frazey		
Gene Falkowski	11/97	1997	Pete Amstutz	05/07	2007
Arthur (Bill) Jacques	01/98	1998	Charles Spradlin	05/07	2007
Bus Woods	01/98	1998	Donald R. "Bob" Douglass		2007
Frank M. Brooks	03/98	1998	Vincent Hiebsch	11/07	2007
Robert F. Walters	04/98	1998	Glen C. Thrasher	03/08	2008
Stephen Powell	04/98	1998	Peg Walters	06/08	2008
Deane Jirrels	05/98	1998	Theodore "Ted" Sandberg	07/08	2008
William G. Iversen	07/98	1998	James Ralstin	11/08	2008
Ann E. Watchous	08/98	1998	Earl Brandt	04/09	2009
W.R. "Bill" Murfin	09/98	1998	Walter DeLozier	05/09	2009
Donald L. Hellar	11/98	1998	Don D. Strong	01/10	2010
oseph E. Rakaskas	01/99	1999	John Stone	02/10	2010
Charles W. Steincamp	02/99	1999	Craig Caulk	03/10	2010
		1999	Joseph E. Moreland, Jr.	03/10	2010
Robert and Betty Glover	10/96				
Howard E. Schwerdtfeger	11/98	1999	Gene Garmon	03/10	2010
W. W. "Brick" Wakefield	03/99	1999	James F. Dilts	05/10	2010
7. Richard Hoover	01/00	2000	Jerry Pike	05/10	2010
Warren E. Tomlinson	01/00	2000	Donald Hollar	06/10	2010
ames A. Morris	01/00	2000	Delbert Costa	08/10	2010
Eric H. Jager	03/00	2000	John Tanner	08/10	2010
Kenneth W. Johnson	03/00	2000	William (Bill) Owen	09/10	2010
Dean C. Schaake	03/00	2000	Harold (Hal) Brown	10/10	2010
Fred S. Lillibridge	05/00	2000	Edmund G. Lorenz	11/10	2010
lerry A. Langrehr	07/00	2000	Thomas E. Black	05/11	2010
				07/11	2011
Clark A. Roach	07/00	2000	Wayne E. Walcher		
Floyd W. "Bud" Mallonee	10/00	2000	Henry F. Filson	07/11	2011
Ralph W. Ruuwe	09/00	2000	Thomas Ray	07/11	2011
Robert L. Slamal	02/01	2001			





### **All Around You**

### Weatherford has always been driven by your needs.

Now, with the addition of Precision Energy Services we're continuing to build a world of skills, services and technologies that revolve – and evolve – around you.

### The result?

An expanded global network of 25,000 people, 730 service bases and 87 manufacturing facilities in 100 countries.

This increased local knowledge and service is there to support you anywhere, anytime. From midday in the Middle East to midnight in the middle of nowhere.

And with greatly strengthened capabilities in the critical evaluation skills of directional drilling and wireline logging, we can do even more to improve the profitability and productivity of your wells.

To see how our sphere of services can work for you, visit **www.weatherford.com** or contact either your Weatherford or former Precision Energy Services representative.

Drilling | Evaluation | Completion | Production | Intervention

© 2006 Weatherford International Ltd. All rights reserved. Incorporates proprietary and patented Weatherford technology.

### **CHANGE SERVICE REQUESTED**

KGS BULLETIN May—June 2012

### May 2012

Sun	Mon	Tue	Wed	Thu	Fri	Sat
		1 tech talk	2	3	4	5
6	7	8 KGS Board	9	10	11	12
13	14	15 tech talk	16	17	18	19
20	21	22 tech talk	23 KGF Spring Mixer	24	25	26
27	28 Library closed	29 tech talk	30	31		

### **June 2012**

Sun	Mon	Tue	Wed	Thu	Fri	Sat
					1	2
3	4	5	6	7	8	9
10	11	12	13	14	15	16
17	18	19	20	21	22 KGS Golf	23
24	25	26	27	28	29	30